
May 2015

CANADIAN COLUMBIA BASIN REGIONAL FRAMEWORK FOR AN AQUATIC INVASIVE SPECIES PROGRAM: 2015 TO 2020



*Revised April 2016* Columbia Basin Aquatic Invasive Species Steering Committee

#### ACKNOWLEDGEMENTS

This Aquatic Invasive Species program framework is the result of a collaborative effort between many different partners. This document was originally written by Juliet Craig, Silvering Ecological Consulting in May 2015 with funding provided by Columbia Basin Trust and direction provided by an interim Steering Committee (Appendix A). This living document is updated annually through the Columbia Basin Aquatic Invasive Species Steering Committee (CBAIS).

Special thanks to the 2016 Columbia Basin Aquatic Invasive Species Steering Committee:

- Penni Adams, Northwest Invasive Plant Council
- Terry Anderson, Ministry of Forests, Lands and Natural Resource Operations
- Kenton Andreashuk, Canadian Columbia River Inter-Tribal Fisheries Commission
- Sarah Boyle, Parks Canada
- Joe Caravetta, Ministry of Environment
- Tara Clapp, Columbia Basin Watershed Network
- Khaylish Fraser, Central Kootenay Invasive Species Society
- Laura Gaster, Columbia Shuswap Invasive Species Society
- Matthias Herborg, Ministry of Environment
- Doug Johnson, BC Hydro and Fish and Wildlife Compensation Program
- Misun Kang, Canadian Columbia River Inter-Tribal Fisheries Commission
- Hamish Kassa, Columbia Shuswap Regional District
- Todd Larsen, East Kootenay Invasive Species Council
- Josh Lockwood, Ministry of Environment
- Korie Marshall, Northwest Invasive Plant Council
- Val Miller, Ministry of Forests, Lands and Natural Resource Operations
- Krystal Mitchell, Invasive Species Council of BC
- Allana Oestreich, Ministry of Forests, Lands and Natural Resource Operations
- Jodi Romyn, Invasive Species Council of BC
- Natalie Stafl, Columbia Shuswap Invasive Species Society
- Robyn Hooper, Columbia Shuswap Invasive Species Society
- Jennifer Vogel, Central Kootenay Invasive Species Society
- Will Warnock, Canadian Columbia River Inter-Tribal Fisheries Commission
- Amanda Weber-Roy, BC Parks
- Kate Wilson, Alberta Environment and Parks
- Tom Woolfe, Idaho State Department of Agriculture

We are extremely grateful to Columbia Basin Trust for funding this program.



Cover photo credit: US Fish and Wildlife Service (Zebra mussels); Juliet Craig (Yellow flag iris); Jarek Tuszynski, Wikipedia (American bullfrog); A. Fox, U. of Florida, Bugwood (Eurasian water-milfoil)

#### **EXECUTIVE SUMMARY**

Aquatic Invasive Species (AIS) are nonindigenous species that impact, or have the potential to impact, the ecology, economy, and social opportunities of the Columbia Basin. In recognition of these concerns, the Columbia Basin Trust and the four regional invasive species organizations operating in this region (Central Kootenay Invasive Species Society, East Kootenay Invasive Species Council, Columbia Shuswap Invasive Species Society and Northwest Invasive Plant Council) are developing or expanding their current AIS programs. The purpose of this document is to provide a framework for regional invasive species organizations and their partners to promote a proactive, strategic, collaborative and coordinated approach to AIS prevention and management. The primary focus of this program is to prevent the introduction and establishment of aquatic invasive species (such as zebra and quagga mussels) as well as to enhance coordination, response, and management of other priority aquatic invasive species. This program applies to the Canadian Columbia Basin in south-eastern British Columbia where waterbodies drain into the Columbia River prior to it flowing into the United States.

Since many species are introduced and spread in the same ways, addressing the pathways and vectors, rather than focusing on species, is an effective approach. This program framework sets out two key strategies for addressing this pathway: boat decontamination and public outreach. Prevention is aimed at outreach for human-assisted pathways of introduction and spread, including recreational water activities (e.g. boating, angling, diving), horticultural and water garden trade, pet and aquarium trade, intentional illegal fishing introductions, and marine works and water-based restoration activities. Prevention also includes increased efforts toward watercraft inspection and decontamination since one of the highest risk pathways of introduction, particularly for zebra and quagga mussels, is by contaminated watercraft.

Focal aquatic invasive species have been identified for this program based on pathways of introduction, probability of establishment, current distribution, and potential impacts. The management approach for each group of species has been outlined depending on the role of the provincial government (i.e. some species are provincial EDRR species), the scope and expertise of regional invasive species organizations (e.g. currently invasive species organizations do not have invasive fish expertise), and the feasibility of management actions given available tools.

The program framework is designed to reflect shared goals and priorities and to facilitate a coordinated approach and may be undertaken by regional invasive species organizations and partner organizations. The timeline, organization(s) responsible, and details for each task will be identified in regional invasive species organization's annual work plans. Local and regional stewardship groups and other partners are encouraged to work with their regional invasive species organizations to identify projects and actions that work towards the goals of these program areas. The five areas of focus for the AIS Program are Coordination and Collaboration, Education and Outreach, Watercraft Inspection and Decontamination, Monitoring and Research, and Response and Management. For each of these program areas, Goals and Action Items are identified.

# CONTENTS

Acknowledgements	ii
Executive Summary	_iii
Background	1
Purpose	
AIS Program Area	
Implementation Principles	
Who is this Program Framework For?	
Priority Aquatic Invasive Species and Pathways	_ 4
Priority Aquatic invasive Species	4
Natural Pathways of Introduction	7
Human Pathways for AIS Introduction and Spread	9
Framework for Regional AIS Program	12
Coordination and Collaboration	_ 13
Education and Outreach	_ 14
Watercraft Inspection and Decontamination (WID)	_ 16
Monitoring and Research	_ 16
Response and Management	_ 17
Additional Resources	18
Appendix A: List of Original Columbia Basin AIS Steering Committee Members (2014-15)	_19
Appendix B: List of Acronyms	_ 20
Appendix C: Completed Activities	
Appendix D: Aquatic and Riparian Species regulated in BC	22
Appendix E: Draft Ranking Matrix for Monitoring Priority of Water Bodies	_23
Appendix F: Map of Veliger monitoring sites (2012-14)	_25
Appendix G: Map of Aquatic Plant Sampling Sites (2010-14)	_ 26
Appendix H: AIS Locations	_27

## LIST OF TABLES

Table 1: Management approach for aquatic invasive species.	_ 6
Table 2: Aquatic invasive species with potential natural introduction pathways into the Program Area.	_ 8
Table 3: Priority pathways and target action items for prevention and outreach of aquatic invasive species in the	
Basin	10

### LIST OF FIGURES

Figure 1: Administrative boundaries of Canadian Columbia Basin Aquatic Invasive Species program area including regional invasive plant committee boundaries.	
Figure 2: Overview of how regional AIS program aligns with province-wide initiatives. The majority of this AIS program will be delivered by the regional invasive species organizations and their regional partners.	. 3
Figure 3: Columbia Basin Trust portion (marked in red line) of the Columbia River Basin	. 7
Figure 4: Diagram of five program areas for the Aquatic Invasive Species Program for the Columbia Basin	12

#### BACKGROUND

#### PURPOSE

Aquatic Invasive Species (AIS)<sup>1</sup> are non-indigenous species that impact, or have the potential to impact, the ecology, economy, and social opportunities of the Columbia Basin. In recognition of these concerns, the Columbia Basin Trust and the four regional invasive species organizations operating in this region (Central Kootenay Invasive Species Society, East Kootenay Invasive Species Council, Columbia Shuswap Invasive Species Society and Northwest Invasive Plant Council) have developed or expanded their current AIS programs. The purpose of this document is to provide a framework for regional invasive species organizations and their partners to promote a proactive, strategic, collaborative and coordinated approach to AIS prevention and management. This Framework facilitates an AIS program that is consistent and complimentary to the efforts of the Province of BC and neighbouring jurisdictions and focuses resources where they are most effective within a 5-year time frame. The primary focus of this program is to prevent the introduction and establishment of aquatic invasive species (such as zebra and quagga mussels) as well as to enhance coordination, response, and management of other priority aquatic invasive species.

#### AIS PROGRAM AREA

This program applies to the Canadian Columbia Basin where waterbodies drain into the Columbia River north of the border with the United States (hereafter referred to as the "Basin"), which includes the operating areas encompassed by the Central Kootenay Invasive Species Society (CKISS), East Kootenay Invasive Species Council (EKISC), eastern portion of the Columbia Shuswap Invasive Species Society (CSISS) and southeastern tip of the Northwest Invasive Plant Council (NWIPC)(Figure 1). Although activities focus primarily on south-eastern BC, they are designed to be consistent with broader initiatives of the Province of BC and the Invasive Species Council of BC (ISCBC). Many priority action items were identified as provincial in scope and, where relevant, the Basin would provide a supportive role for piloting or otherwise enhancing these activities.

#### IMPLEMENTATION PRINCIPLES

- ✓ Strive for coordinated activities and avoid duplicating efforts
- ✓ Recognize scope and roles of regional invasive species organizations and their partners
- ✓ Celebrate success, particularly when goals of strategy are met

#### WHO IS THIS PROGRAM FRAMEWORK FOR?

This Program Framework was designed primarily to increase collaboration between regional invasive species organizations and their partners in the Basin, such as local stewardship groups and provincial agencies, for delivering their AIS programs. Regional invasive species organizations are non-profit societies that have no legal land or water management jurisdiction. One of the primary roles of these organizations is outreach and awareness, a critical component of AIS prevention. Regional invasive species organizations also participate in monitoring, treatments and

<sup>&</sup>lt;sup>1</sup> For a list of acronyms, Appendix B

research activities by working in partnership with other organizations. This Program Framework may also be utilized by the partners of regional invasive species organizations to identify shared priorities that promote a consistent and coordinated approach to AIS management in the Basin.

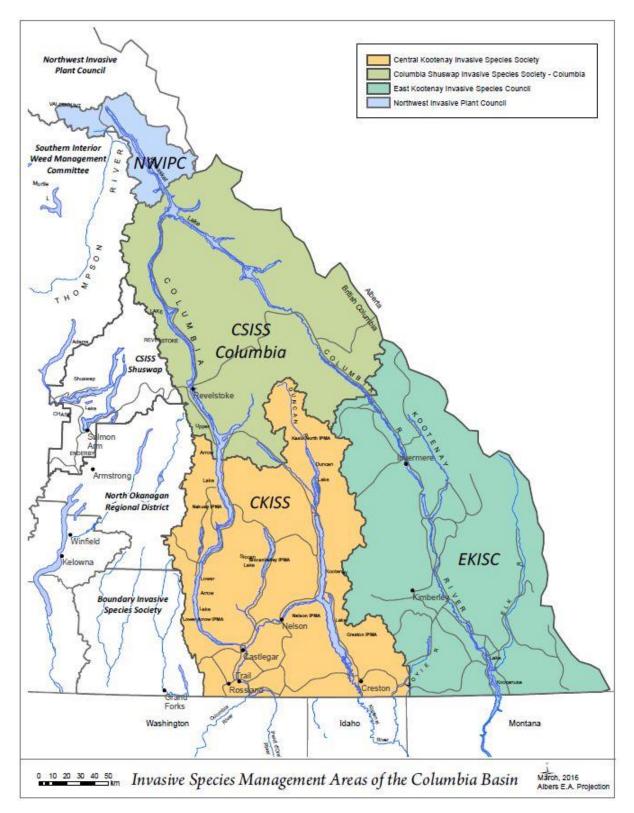


Figure 1: Administrative boundaries of Canadian Columbia Basin Aquatic Invasive Species program including regional invasive species organization boundaries.

The scope and roles of the regional program in the Basin are designed to recognize the broader initiatives in the Province of BC<sup>2</sup> and neighbouring jurisdictions. One of the highest priorities of this program is to ensure that it compliments Provincial activities, remains within the scope of regional invasive species organization's roles, and does not duplicate efforts. To illustrate the context within which this AIS program is nested, the following diagram describes some of the roles of organizations carrying out AIS activities in BC and bordering regions (Figure 2).



Figure 2: Overview of how regional AIS program aligns with province-wide and border region initiatives. The majority of this AIS program will be delivered by the regional invasive species organizations and their regional partners.

<sup>&</sup>lt;sup>2</sup> See the BC Provincial Government Invasive Species Strategic Plan: <u>https://www.for.gov.bc.ca/hra/invasive-species/Publications/Prov\_IS\_Strategy.pdf</u>

#### PRIORITY AQUATIC INVASIVE SPECIES AND PATHWAYS

#### PRIORITY AQUATIC INVASIVE SPECIES

Focal aquatic invasive species have been identified for this program based on pathways of introduction, probability of establishment, current distribution, and potential impacts (Table 1). Since the pathways of introduction and vector of spread for many AIS are similar, focusing on the prevention of one or two species in each pathway or species group will ideally prevent the spread of many other AIS. The management approach for each group of species has been outlined depending on the role of the provincial government (i.e. some species are provincial EDRR species), the scope and expertise of regional invasive species organizations (e.g. currently regional invasive species organizations do not have invasive fish expertise), and the feasibility of management actions given available tools. A comprehensive list of all AIS of concern is available as a spreadsheet.



**Riparian plants** include species such as yellow flag iris, purple loosestrife, giant hogweed and invasive knotweeds that grow at the edge of aquatic environments. These species are generally introduced as horticultural species and can "jump the garden fence" to invade and impact riparian areas. The management action for each riparian plant species has already been defined in each regional invasive species organization's current operational plan.

Yellow flag iris Photo credit: Juliet Craig



**Hydrilla** Photo credit: Chris Evans, Bugwood

**Aquatic plants** include species that are partly or wholly submerged such as Eurasian watermilfoil, curly-leaf pondweed and fragrant water lily. Given the limited effectiveness of mechanical control of these species and the current lack of herbicide tools to treat them in BC, prevention is generally the focus. Some aquatic plant species are included on the BC Government's Prohibited Species List<sup>3</sup> and are considered by the Province to require "Early Detection, Rapid Response (EDRR)" tactics. For these species, the Province takes the lead role in management action if the species is detected. Regional invasive species organizations will report these species immediately to the provincial government if they are detected during surveillance activities, assist with management (where required), and focus on education and outreach to prevent introduction and spread. Regional invasive species organizations and/or local governments will take the lead for management of aquatic plant species that are not on the BC Prohibited Species list, including outreach, inventory, and potentially treatment activities.

<sup>&</sup>lt;sup>3</sup> https://www.for.gov.bc.ca/hra/Plants/invasive-species/Proposed Prohibited Noxious Weeds Feb2015.pdf



Zebra Mussels Photo credit: US Fish and Wildlife Service

Aquatic invertebrates, including zebra and guagga mussels (ZQM), are regulated under the BC Wildlife Act Controlled Alien Species Regulation (Appendix D) which gives authority to Conservation Officers and other provincial officers to inspect and issue a decontamination order for watercraft and equipment with signs of mussel contamination. The BC Government is taking the lead in provincial early detection by operating mandatory watercraft inspection stations throughout the Columbia Basin and elsewhere in the province, and in mussel response. In addition, they are promoting their "Report All Poachers and Polluters" (RAPP) line for mussel reporting and taking the lead in provincial highway signage. Regional invasive species organizations will provide "Clean, Drain, Dry" outreach for mussel prevention, promote boat wash activities and watercraft decontamination, and participate in veliger (mussel larvae) sampling. Since other aquatic invertebrates, such as New Zealand Mudsnail, will also be addressed under these activities, no other specific invertebrate management actions have been defined.



**Fish**, including invasive species, are currently managed by the provincial government as well as other groups including the Fish and Wildlife Compensation Program (FWCP), BC Hydro, and the Upper Columbia White Sturgeon Recovery Initiative. Historically, regional invasive species organizations have not participated in fish management and do not currently hold this expertise. Regional invasive species organizations will focus on education and awareness for fish, particularly for the pathways of intentional illegal release and the aquarium trade.

Northern Pike Photo credit: Jeremy Baxter



American Bullfrog Photo credit: Jarek Tuszynski, Wikipedia

**Other aquatic invasive vertebrates** (not including fish) include the American Bullfrog, which is known to occur in the Central Kootenay region's Pend D'Oreille IPMA, as well as just across the U.S. border from Creston in Idaho, both of which could pose significant risks to at-risk northern leopard frog populations. American bullfrogs are also suspected to occur in the East Kootenay region. The provincial government is coordinating the management of these species in BC and regional invasive species organizations will focus on outreach and education (e.g. "Don't Let It Loose") and participate in surveillance and management as required.

#### Table 1: Management approach for aquatic invasive species.

Species Group	Examples of priority species	Management Approach	R	egional i	nvasive s	pecies orga	inizatio	on role
	Species		Prioritization of sites	Inventory/ Surveillance	EDRR Reporting	Treatments	Outreach	Collaboration with local groups
Riparian plants	Yellow flag iris Purple loosestrife Policeman's helmet Giant hogweed Invasive knotweeds	As per regional organization IPMA management plans; Management approach and response led by each regional invasive species organization	<ul> <li>Image: A start of the start of</li></ul>	✓	✓	V	•	~
Aquatic plants on Prohibited Species List (Provincial EDRR)	Brazilian elodea Water hyacinth Hydrilla	EDRR Response led by MFLRNO Regional involvement when required		✓	✓		•	~
Aquatic plants NOT on Prohibited Species List	Curly-leaf pondweed Eurasian water-milfoil Fragrant water lily Flowering rush	Management approach and response led by each regional invasive species organization or local government		✓	~	✓ Partici- pation where required	✓	~
Aquatic invertebrates	Zebra quagga mussel New Zealand mudsnail Rusty crayfish	Management approach and response led by provincial government. Regional involvement when required		✓	✓		✓	✓
Fish	Northern pike Yellow perch Large mouth bass	Management approach and response led by provincial government. Regional involvement when required		✓	✓		✓	✓
Vertebrates (non-fish)	American bullfrog	Management approach and response led by provincial government. Regional involvement when required		<b>√</b>	~	V	✓	✓

#### NATURAL PATHWAYS OF INTRODUCTION

Pathways are the geographic routes by which AIS are introduced to the Basin. Pathways may be natural (e.g. downstream flow of flowering rush, natural movement of bullfrogs), or may be human-related. The primary natural pathway of AIS introduction into the Basin is via waterways, particularly those that flow into the Basin. The Columbia River begins at Columbia Lake and flows north through the East Kootenay and Columbia Regions, south through the Central Kootenay and then flows through Washington and Oregon before draining into the Pacific Ocean (Figure 3). The Columbia River Basin includes rivers, streams and other water bodies that ultimately drain into the Columbia River, such as the Elk, Kootenay and Slocan river systems. For the context of this program, the "Basin" refers to the Columbia Basin Trust area, which includes only those waterbodies and drainage areas that flow into the Columbia River north of the US Border.



Figure 3: Canadian Columbia Basin region for this Framework for AIS Program (marked in red line)<sup>4</sup>.

Given this flow of water bodies, there are several natural pathways of introduction for downstream and upstream movement of AIS into the Basin (Table 2). These natural pathways are a high priority for surveillance and monitoring activities, particularly for AIS found across the border. For many species, research is required to determine if and how they can be prevented from natural introduction (e.g. flowering rush, American bullfrog).

<sup>&</sup>lt;sup>4</sup> Map by Kmusser - self-made, based on USGS and Digital Chart of the World data.. Licensed under CC BY-SA 3.0 via Wikimedia Commons http://commons.wikimedia.org/wiki/File:Columbiarivermap.png#mediaviewer/File:Columbiarivermap.png.

Table 2: Aquatic invasive species with potential natural introduction pathways into the Program Area.

River System	AIS in waterway	Comments
Kootenai River	American bullfrog	Surveillance done on bullfrogs in 2014 and none detected
Francisco de la caral flavora	Eurasian water-milfoil	Already established in BC Kootenay River
From Idaho and flows into the B.C. Kootenay	Brook trout	
River at Creston	Brown bullhead	
	Mosquitofish	
	Pumpkinseed, largemouth bass, yellow perch	
	Curly leaf pondweed	Already established in BC Kootenay River
Pend D'Oreille River	Curly leaf pondweed	
	Eurasian water-milfoil	
From Washington and flows into B.C. at Nelway	Flowering rush	Has not been detected to date in Canadian Pend D'Oreille (PDO) River
	Yellow flag iris	Small sites have been detected and treated in Canadian PDO River
	American bullfrog	Present in the Pend D'Oreille IPMA, Canada
	Purple loosestrife	Has not been detected to date in Canadian PDO River
	Asian Clam	Present in Lake Pend D'Oreille
	Chinese Mystery Snails	Present in Priest Lake Idaho. Enters PDO River downstream from Lake PDO
	Northern pike and walleye	Noxon Rapids reservoir and a few lakes in Lower Flathead drainage
	Lake trout, brown trout, black crappie, yellow perch, smallmouth bass, pumpkinseed and bullhead	Present in Lake Pend D'Oreille
	Virile crayfish	Known presence throughout PDO system from Flathead Lake to Lake PDO. Also present in Lake Roosevelt, WA (Columbia River)
Columbia River	Northern pike and walleye	Northern pike already in Columbia River from Trail to south of Hugh Keenlyside Dam;
Flows south from Trail, BC, into Washington	Common carp, smallmouth bass, yellow perch, lake whitefish, lake trout	Present in the Columbia River up to the Hugh Keenlyside Dam and Brilliant Dam.
Koocanusa	Yellow perch	
Flowe couth from	Brook trout	
Flows south from Newgate, BC, into Montana		Many fishing blogs/threads mention the presence of pike, small and largemouth bass in Koocanusa. Have found no official confirmation.
Flathead River	American bullfrog	Located near Kalispell, Montana upstream from Flathead Lake. Can migrate over land.
Flows south from	Flowering rush	Has been spreading northwards, perhaps by wildlife
Flathead, BC, into Montana	Northern pike, small mouth bass, black bullhead, pumpkinseed, yellow perch	Present in Flathead Lake. These species would be unlikely to migrate up the Upper Flathead to Canada
	Brook trout, brown trout	Flathead Lake

#### HUMAN PATHWAYS FOR AIS INTRODUCTION AND SPREAD

Intentional human pathways of introduction include activities such as planting invasive horticultural species or releasing fish into lakes. Pathways may also be unintentional, such as aquatic "hitch-hikers" on watercraft. Once introduced into the Basin, various vectors spread AIS from source populations to new destinations (e.g. fishing gear, boats, intentional illegal fish stocking). Addressing both pathways of introduction and vectors of spread is a critical component of AIS prevention. Since many species are introduced and spread in the same ways, addressing the pathways and vectors, rather than focusing on species, is an effective approach. This program framework sets out two key strategies for addressing this pathway: boat decontamination and public outreach.

One of the highest risk pathways of introduction, particularly for zebra and quagga mussels, is by contaminated watercraft. Watercraft inspection stations in many US States, including Idaho and Montana, have identified and addressed mussel-fouled boats heading for BC waters. The microscopic veligers (mussel larvae) can stay alive in wet conditions (such as bilge water, wet gear, engine water) for up to 30 days allowing for easy and unintentional transport of these species. Decontamination of these watercraft and associated equipment is a critical component of preventing the introduction of invasive mussels to the Columbia Basin. Recent changes to the *Wildlife Act of BC* Controlled Alien Species Regulation provide authority to the provincial government to issue decontamination orders for watercraft suspected of containing live or dead mussels. The establishment of watercraft inspection and decontamination stations in the Basin are a critical component of AIS prevention. The Province of BC is the lead agency for establishing and operating watercraft inspection and decontamination stations across the province.

Outreach strategies in this AIS Program to prevent human-caused AIS introductions are based on the concept of community-based social marketing<sup>5</sup>, whereby key messages are promoted to encourage specific behaviours. The Invasive Species Council of BC (ISCBC) has developed key messages for specific AIS-related behaviours including "Clean, Drain, Dry" your boat (and other water-based equipment) to remove aquatic hitch-hikers, "Don't Let it Loose" to discourage the release of pets, and "PlantWise" to encourage the use of non-invasive species for water gardens and other horticultural purposes. To be consistent with this province-wide approach, the education and outreach component of this program will focus on changing behaviour of target audiences for specific priority pathways of introduction and spread (Table 3).

<sup>&</sup>lt;sup>5</sup> <u>http://www.cbsm.com/public/world.lasso</u>

Table 3: Priority pathways and target action items for education and outreach of aquatic invasive species in the Basin.

Pathway of Introduction	Strategy	Target Audience	Key message	Feature species <sup>⁵</sup>
Recreation (boating, fishing, diving)	Disseminate AIS messaging and encourage CDD behaviour	Boaters, anglers and divers	Protect our waters, Clean, Drain, Dry	Zebra and quagga mussels; NZ mudsnail
groups, Conduct Send ou Prioritiz	and maintain overall contact list (fis houseboat associations, water recre brochure runs and put up posters treach about CDD to contact list an boat ramps for outreach; utilize P boat events for info booths ne potential signage location (base	eation clubs and centres) for "Clean, Drain, Dry" (CDD) d offer presentations and dem riority Matrix for boat ramp Lo	nonstrations on CDD ocations	shops, stewardship
Horticulture and water garden trade	Promote PlantWise program	Horticultural centres, garden clubs, and stores	PlantWise	Yellow flag iris and invasive knotweeds; fragrant water lily; flowering rush
Conduct	brochure runs and put up posters i	tor "PlantWise"		
<ul> <li>Visit gar to review</li> <li>Provide</li> <li>Provide</li> <li>Provide</li> </ul>	brochure runs and put up posters den centres to offer training/works w inventory presentations to garden groups display booth or presentations at g information for Landscape Certifica e "PlantWise" garden centres and b	hops/resources on species to arden tours/shows ition Courses with Codes of Co	onduct and/or principles	
<ul> <li>Visit gar to review</li> <li>Provide</li> <li>Provide</li> <li>Provide</li> </ul>	den centres to offer training/works w inventory presentations to garden groups display booth or presentations at g information for Landscape Certifica	hops/resources on species to arden tours/shows ition Courses with Codes of Co	onduct and/or principles	

<sup>&</sup>lt;sup>6</sup> Although the primary target species is the priority for outreach and management, the strategies address many other AIS.

Table 3 cont.: Priority pathways and target action items for education and outreach of aquatic invasive species in the Basin.

Pathway of Introduction	Strategy	Target Audience	Key message	Feature species
IntentionalEducate anglers about impactsunauthorizedand consequences of illegalintroductionsfish introductions			<b>Don't Let it Loose</b> invaders make bad neighbours	Northern pike
Consider	message "Don't Let it Loose" and i signage at sites where high priorit to explore and identify further out	y fish AIS occur (e.g. Castlega	• .	)
Agency and restoration activities	Promote decontamination and other prevention procedures into contracts, standard operating procedures, official community plans, and policies	Agencies that do water monitoring, fire suppression, AIS harvesting	Protect our waters, Clean, Drain, Dry	Eurasian water-milfoil; Zebra and quagga mussels
keepers of Provide i practices	nformation/ presentations/ trainin on CDD (e.g. NCC, FWCP, stream ke nformation to organizations who d within contract requirements	eepers, stewardship groups) levelop contracts for water-b	ased work so they can incl	ude best management
•	S Workshop that includes information (e.g. CSISS AGM 2015 to mod		quipment disinfection, bo	at decontamination, AIS
Industrial Marine Works <sup>7</sup>	Promote the adoption of policies and procedures for equipment cleaning and decontamination <sup>8</sup>	Industrial marine companies	Protect our waters, Clean, Drain, Dry	Eurasian water-milfoil; Zebra and quagga mussels
-	pportunities to contact or provide to explore and identify further out			

 <sup>&</sup>lt;sup>7</sup> E.g. equipment used to build and repair bridges, dredge navigation channels, install docks and breakwaters, underwater work diving equipment, boat hoists and lifts, AIS harvesting equipment, etc.
 <u><sup>8</sup> http://gallery.mailchimp.com/e33c86939a981667760e6a3a2/files/MoE\_CAS\_training\_V1.pdf</u>

#### FRAMEWORK FOR REGIONAL AIS PROGRAM

The following program framework is designed to reflect shared goals and priorities and to facilitate a coordinated approach and may be undertaken by regional invasive species organizations and partner organizations. The timeline, organization(s) responsible, and details for each task will be identified in regional invasive species organization annual work plans. Local and regional stewardship groups and other partners are encouraged to work with their regional invasive species organizations to identify projects and actions that work towards the goals of these program areas. The five areas of focus for the AIS Program are Coordination and Collaboration, Education and Outreach, Watercraft Inspection and Decontamination, Monitoring and Research, and Response and Management (Figure 4).

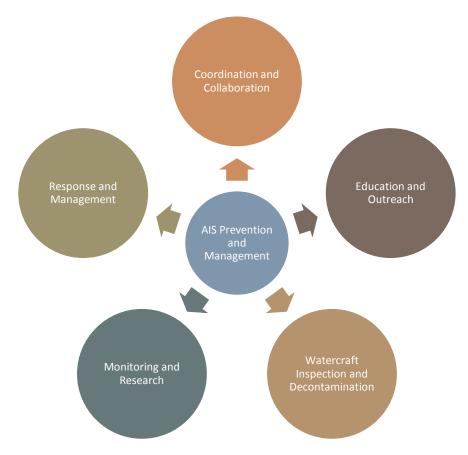


Figure 4: Diagram of five program areas for the Aquatic Invasive Species Program for the Columbia Basin.

# GOAL 1.1: ESTABLISH A COORDINATED AIS PROGRAM IN THE BASIN, BUILDING ON EXISTING EFFORTS AND INTRODUCING NEW ONES

- Maintain a basin-wide AIS Steering Committee (that includes a representative from each regional invasive species organization) to oversee implementation of this Program.
- □ Promote regional invasive species organizations as the "go to" organizations for AIS in the Basin.
  - Regional invasive species organizations can play an important role as a coordinating body for AIS activities in the Basin.
- Maintain an AIS Coordinator for each regional invasive species organization (in addition to the CB AIS Lead Coordinator) to maintain communication for on-the-ground coordination of efforts
- Maintain communication, and participate as required, with species-specific working groups established for priority AIS and identify opportunities to participate
  - E.g. American bullfrogs, northern pike, flowering rush
- Maintain regular and two-way information flow with cross-border and provincial initiatives through the AIS Steering Committee
  - E.g. MFLNRO, ISCBC, and US Columbia Basin ZQM group (100<sup>th</sup> Meridian)
- Maintain a list of all local organizations involved in AIS including their roles and responsibilities, their activities, and waterbodies in which they are active
  - See MS Excel Workbook titled: AIS Partners in Columbia Basin.xls
- Maintain a webpage for the CB AIS Basin-wide program that includes:
  - o List of project partners' activities and relevant links
  - Alerts on new/approaching species
  - $\circ$   $\;$  Where to report AIS in the Basin  $\;$
- □ Produce annual communication that highlights achievements of the AIS Program
- Revisit this AIS Program Framework annually to check-in with previous year's activities and adapt and modify this document as required

# GOAL 1.2 FACILITATE COORDINATED PRIORITIES AND ACTIVITIES FOR MAXIMUM EFFICIENCY AND EFFECTIVENESS

- □ Maintain a list of priority species with their associated known locations and pathways of introduction
  - See MS Excel Workbook titled: CB AIS List.xls and maps in Appendix H
- Develop collaborative actions between agencies and organizations, including cross-border initiatives
  - $\circ$  Ensure that cross-border initiatives are carried out in collaboration with the Provincial Government
- Maintain communication with provincial and province-wide programs to align with provincial priorities
  - Through CB AIS Steering Committee

#### GOAL 1.3: IDENTIFY MODELS AND OPTIONS FOR LONG-TERM STABLE FUNDING

- Bring four regional invasive species organizations together to identify collaborative funding opportunities
- Identify, seek and acquire a range of funding models, partners and opportunities

#### GOAL 1.4: EVALUATE AND CELEBRATE SUCCESS

- Monitor success of AIS Program and associated activities through a twice annual review of committee and partner achievements
  - Check-in by AIS Steering Committee and AIS Coordinators of which action items have been completed or addressed and to determine funding opportunities in the fall, and to discuss upcoming seasons workplans in the spring
- Develop a "report card" of AIS in the Basin every three to five years: new AIS introductions, extent of infestations, and success of eradication efforts
- Develop and utilize a method of evaluating the outreach program by creating a baseline survey to measure change in knowledge and/or behaviour
  - E.g. Tracking form for recording how many and which invasive species are being sold in garden and aquarium centres
  - E.g. Tracking form for discussions at display booth and outreach events to find out if people have heard of Clean, Drain, Dry (or PlantWise or Don't Let It Loose), where they heard about it, and if they follow it
  - E.g. Boat Ramp Outreach Survey
- □ Host a regional AIS forum every 3 to 5 years to share expertise, review program and celebrate success

### EDUCATION AND OUTREACH

### GOAL 2.1: IMPLEMENT SUCCESSFUL BEHAVIOURAL CHANGE PROGRAMS WITH CONSISTENT AND PROVEN MESSAGES THAT TARGET KEY PATHWAYS

- Utilize community-based social marketing (CBSM) and social networking tools (Facebook, website) and other appropriate messaging (e.g. Clean, Drain, Dry; PlantWise; Don't Let it Loose)
  - Work with ISCBC on changing behaviour to stay engaged with new and emerging opportunities provincially and within the Basin
  - Develop and distribute targeted resources for horticultural Industry, horticultural consumers, boaters, anglers (Table 3). E.g. certification manuals, code of conduct, education materials/handouts, staff training, E-communications, mobile apps, magazine articles, press releases, signs, decals, brochures
- Utilize most effective key messages, locations, methods, and audiences for priority pathways (Table 3)
- Ensure regional outreach is consistent with the ISCBC BC Education and Outreach Framework for Invasive Species (in development)
- □ Maintain a list of all relevant audiences to target for presentations, brochures, posters
  - E.g. horticultural centres, marinas, boat repair shops, angling clubs, etc. (Table 3)
  - See MS Excel Workbook titled: *AIS Partners in Columbia Basin.xls*
- Provide outreach at relevant community events and with relevant audiences
  - E.g. garden clubs, fly fishing symposium, wakeboarding competition, fishing derbies, garden tours
- □ Write regular articles and press releases to distribute to media and local group's newsletters
- Install signage by identifying existing and potential locations of signs, kiosks and billboards (except at provincial and federal border crossings)
  - Fill in gaps at high priority locations
  - $\circ$   $\;$  Maintain a spreadsheet of sign locations and the key message at each location  $\;$
- □ Coordinate the development of a CB AIS brochure that is consistent between regions

- Promote AIS education in schools by providing a guest speaker program or train the trainer or delivering programs
- Provide programs to youth (e.g. Girl Guide, Scouts, Junior Naturalists, Summer camps, Home-school groups)
- Provide training workshops to relevant audiences
  - E.g. PlantWise for horticultural centres; CDD for anglers, etc. (Table 3)

# GOAL 2.2 REDUCE THE POTENTIAL FOR AIS-FOULED BOATS AND EQUIPMENT TO ENTER LOCAL WATER BODIES THROUGH EDUCATION

- □ Partner with the province-wide Clean, Drain, Dry program
- □ Coordinate with the ISCBC to share resources and messaging
- Target marinas, boat ramps, boat shops, marine mechanics, divers, anglers, etc. for face to face outreach
- Maintain a handout of boat and car wash stations available that do not drain into natural water bodies and advertise these to boaters
  - Promote CDD signs at these venues
- Conduct outreach and coordinate to have WID stations at high priority events
  - E.g. fly fishing symposium, kayak festivals, wakeboarding competitions, BC River's Day, fishing derbies
- Promote training on disinfection protocols to relevant audiences

# GOAL 2.3 ENGAGE STEWARDSHIP GROUPS, COMMUNITY ORGANIZATIONS, EDUCATIONAL INSTITUTIONS AND INDUSTRY FOR AIS OUTREACH

- Coordinate with and provide training (when required) to stewardship groups and others who do aquatic outreach to facilitate incorporating AIS messaging into programs
  - See MS Excel Workbook titled: AIS Partners in Columbia Basin.xls for a list of stewardship groups
  - Ensure that stewardship groups are recognized and compensated for their time
  - Coordinate with the Basin-wide stewardship groups such as the Columbia Basin Watershed Network
- Continue to promote and incorporate AIS training into regional water/wetland training programs
  - Currently Wetland Keepers incorporates AIS fact sheets into the resources of their workshops and will incorporate AIS training as part of the program if it is a local interest
  - Coordinate with ISCBC (who works with province-wide stewardship groups such as BC Wildlife Federation)
- Promote AIS education in secondary schools and post-secondary institutions by providing guest speaker programs or "train the educator" opportunities
- Work with hydro electric utilities to conduct mail-outs, sponsor signs, and develop a mussel-impact on hydropower awareness campaign
  - E.g. FortisBC, BC Hydro, Nelson Hydro

#### GOAL 2.4 ENGAGE LOCAL GOVERNMENTS AND INDUSTRY IN AIS ISSUES

- Develop a template briefing note and associated talking points for meeting with officials
- □ Provide City Council delegations and presentations on the importance of ZQM and other AIS prevention
- Write letters, conduct follow-up phone calls, and provide presentations to elected officials about the importance of AIS prevention and programs.
  - o Prioritize municipalities situated on or nearby lakes

### WATERCRAFT INSPECTION AND DECONTAMINATION (WID)

# GOAL 3.1: REDUCE THE POTENTIAL FOR AIS-FOULED BOATS TO ENTER LOCAL WATER BODIES THROUGH WATERCRAFT INSPECTION AND DECONTAMINATION

- Identify opportunities to collaboratively support watercraft inspection and decontamination stations in the region
- □ Coordinate to have WID stations demonstrated at high priority events
  - E.g. fly fishing symposium, kayak festivals, wakeboarding competitions, BC River's Day, fishing derbies

#### GOAL 3.2 INCREASE DETECTION OF MUSSEL-INFESTED WATERCRAFT

Promote the RAPP line for mussel-reporting

#### MONITORING AND RESEARCH

# GOAL 4.1: DEVELOP A COORDINATED, SPATIALLY COMPREHENSIVE MONITORING PLAN TO MONITOR AREAS AT HIGH RISK OF AIS INTRODUCTIONS

- □ Identify high priority sites for monitoring by developing Basin-wide criteria for prioritizing waterbodies
  - Utilize criteria that are easily defined by regional invasive species organization coordinators (Appendix E)
- Coordinate monitoring activities with provincial government and regional organizations
- Conduct inventories for AIS, including aquatic and riparian plants and ZQM veligers, at high priority water ways
  - Develop a map of monitoring sites by species up to 2015 (Appendices F and G)
- Contribute monitoring location data to the Columbia River Basin Aquatic Invasive Species Database<sup>9</sup>
- □ Identify natural colonization pathways of high priority AIS across the borders
  - See MS Excel Workbook AIS Locations.xls and Appendix H
- Work with Provincial Government to identify experts in identification of species as required

#### GOAL 4.2: PROMOTE AND UTILISE STANDARDIZED MONITORING, DATA SHARING AND REPORTING

- Promote and utilize a centralized database for AIS including IAPP until IASP<sup>10</sup> is available. The fields required for IASP will be<sup>11</sup>:
  - o UTMs (coordinates), species name, survey date, surveyor, jurisdiction
  - Density and distribution of infestation
  - $\circ$  Area of infestation (if possible) or presence/absence
- Promote and distribute BC AIS Monitoring protocols<sup>12</sup>
- Develop expertise within regional invasive species organizations to identify provincial Prohibited and Controlled Alien Species as well as regional priority species

<sup>&</sup>lt;sup>9</sup> <u>http://crbais.psmfc.org/</u>

<sup>&</sup>lt;sup>10</sup> MFLNRO is developing the Invasive Alien Species Program Application that will be centralized database for BC: Available 2016

<sup>&</sup>lt;sup>11</sup> Becky Brown, Invasive Plant Specialist – EDRR Coordinator, MFLRNO, personal communication

<sup>&</sup>lt;sup>12</sup> BC Ministry of Environment is developing standardized AIS monitoring protocols (2016 version in progress)

- □ Report Provincial EDRR species to the Provincial Government
- □ Where applicable, pilot novel monitoring options

#### GOAL 4.3: INCREASE OPPORTUNITIES TO PARTICIPATE IN AIS MONITORING

- Promote a citizen science AIS reporting program and link high priority sites with nearby stewardship groups
   See MS Excel Workbook AIS Partners in Columbia Basin.xls
- Provide training workshops to relevant regional groups on AIS identification, monitoring standards and disinfection protocols

#### GOAL 4.4 PROMOTE AND FACILITATE AIS RESEARCH

- Identify, support and partner with research projects including potential impacts, mitigation techniques and management strategies
- Enable communication of research activities through regional forums, basin webpage or other means

#### RESPONSE AND MANAGEMENT

#### GOAL 5.1: FOLLOW THE PROVINCIAL RESPONSE PLAN FOR ZEBRA AND QUAGGA MUSSELS (ZQM)

- □ Participate on the Provincial ZQM Rapid Response Team<sup>13</sup> as required
- Report any new potential Dreissenid mussel incursion events to the Provincial ZQM EDRR Coordinator
- Report suspected contaminated watercraft to the provincial RAPP line
- Collaborate with the Province where there are opportunities for EDRR and assist in any way possible

# GOAL 5.2: COORDINATE WITH RELEVANT PARTNERS TO PARTICIPATE IN RESPONSE STRATEGY FOR HIGH PRIORITY AIS AS REQUIRED

- Participate on the Provincial EDRR Response Team<sup>14</sup> as required
- Promote regional invasive species organizations as the organization to report sightings of regional priority species
- Develop a response plan for species that are not of provincial EDRR priority but are regional priority species
- Support the development of response tools that can be utilized if a high priority species is detected
- Disseminate annual update of Provincial EDRR activities and fact sheets to membership and networks

GOAL 5.3: CONTAIN AND MANAGE EXISTING AIS INFESTATIONS TO REDUCE IMPACTS AND SPREAD

- □ Identify potential spread patterns for existing AIS infestations to determine where to monitor or contain
- Prioritize AIS sites for management action
  - Consider funding opportunities, jurisdiction, potential impacts, species at risk, and probability of success
- □ Install signage at infested sites of AIS to promote CDD, Don't Let it Loose, or PlantWise to reduce spread
- Develop "alerts" and other tools for new invaders to prevent spread of existing infestations

 <sup>&</sup>lt;sup>13</sup> <u>https://www.for.gov.bc.ca/hra/invasive-species/Publications/Prov\_ZQM\_EDRR\_Plan.pdf</u>
 <sup>14</sup> <u>https://www.for.gov.bc.ca/hra/invasive-species/Publications/Prov\_EDRR\_IS\_Plan.pdf</u>

Columbia Basin AIS Program Framework 2015-2020

#### **ADDITIONAL RESOURCES**

#### **REGIONAL INVASIVE SPECIES ORGANIZATIONS**

General information and resources; specific operational plans for riparian plant species; AIS workplans and projects

- Central Kootenay Invasive Species Society: <u>www.ckiss.ca</u>
- East Kootenay Invasive Species Council: <u>www.ekipc.com</u>
- Columbia Shuswap Invasive Species Society: <u>www.columbiashuswapinvasives.org</u>
- Northwest Invasive Plant Council: <u>www.nwipc.org</u>

#### INVASIVE SPECIES COUNCIL OF BC

• Province wide resources for AIS: www.bcinvasives.ca

#### **INVASIVE SPECIES STRATEGY FOR BC (NON-GOVERNMENT)**

<u>http://bcinvasives.ca/about/invasive-species-strategy-for-bc</u>

#### **PROVINCIAL INVASIVE SPECIES STRATEGIC PLAN**

https://www.for.gov.bc.ca/hra/invasive-species/Publications/Prov\_IS\_Strategy.pdf

#### **PROVINCIAL GOVERNMENT EARLY DETECTION AND RAPID RESPONSE PLANS**

- Invasive Species: <u>https://www.for.gov.bc.ca/hra/invasive-species/Publications/Prov\_EDRR\_IS\_Plan.pdf</u>
- Zebra and Quagga Mussels: <u>https://www.for.gov.bc.ca/hra/invasive-species/Publications/Prov\_ZQM\_EDRR\_Plan.pdf</u>

#### **BC'S NEW CONTROLLED ALIEN SPECIES REGULATION**

- Includes flow chart for watercraft decision-making: <u>http://gallery.mailchimp.com/e33c86939a981667760e6a3a2/files/MoE\_CAS\_training\_V1.pdf</u>
- Full list of Controlled Alien Species: <u>http://www.env.gov.bc.ca/fw/wildlifeactreview/cas/</u>

#### **BC PROPOSED PROHIBITED NOXIOUS WEEDS**

• https://www.for.gov.bc.ca/hra/invasive-species/Proposed\_Prohibited\_Noxious\_Weeds\_Feb2015.pdf

#### **REPORT-A-WEED ONLINE APPLICATION**

<u>https://www.for.gov.bc.ca/hra/Plants/raw.htm</u>

#### **BC AQUATIC INVASIVE SPECIES SURVEY METHODS**

- Prepared by Inter-Ministry Invasive Species Working Group, March, 2015
- <u>https://www.for.gov.bc.ca/hra/invasive-species/Publications/BC Aquatic Sampling March2015.pdf</u>

#### INVASIVE ALIEN PLANT PROGRAM

- Database for invasive plant records. The Map Display is publicly accessible.
- <u>http://www.for.gov.bc.ca/hra/Plants/application.htm</u>

#### DATA BC

- Database for invasive species records
- <u>http://maps.gov.bc.ca/ess/sv/imapbc/</u>

#### COLUMBIA RIVER BASIN AQUATIC INVASIVE SPECIES DATABASE (US AND CANADA)

<u>http://crbais.psmfc.org/</u>

#### **100<sup>TH</sup> MERIDIAN INITIATIVE (ZEBRA AND QUAGGA MUSSEL)**

<u>http://100thmeridian.org</u>

#### INVASIVE MUSSEL VIDEO FOR BC (5 MINUTES - GREAT FOR PRESENTATIONS) http://vimeo.com/125057151

#### APPENDIX A: LIST OF ORIGINAL COLUMBIA BASIN AIS STEERING COMMITTEE MEMBERS (2014-15)

Guidance for the original version of this document, and the process through which it was developed, was provided by the Columbia Basin Aquatic Invasive Species (AIS) Steering Committee:

- Kenton Andreashuk, Canadian Columbia River Inter-Tribal Fisheries Commission
- Joe Caravetta, Ministry of Environment
- Tara Clapp, Columbia Basin Watershed Network
- Alvin Cober, Northwest Invasive Plant Council
- Adam Croxall, BC Hydro
- Rachel Darvill, Columbia Basin Watershed Network
- Dave DeRosa Rosa, Teck Ltd.
- Jason Hawkes, Ministry of Environment
- Matthias Herborg, Ministry of Environment
- Tim Hicks, Columbia Basin Trust
- Hamish Kassa, Columbia Shuswap Regional District
- Crystal Klym, Fish and Wildlife Compensation Program Columbia Basin
- Todd Larsen, East Kootenay Invasive Plant Council
- Allana Oestreich, Ministry of Forests, Lands and Natural Resource Operations
- Trevor Oussoren, Fish and Wildlife Compensation Program Columbia Basin
- Jodi Romyn, Invasive Species Council of BC
- Sheila Street, FortisBC
- Natalie Stafl, Columbia Shuswap Invasive Species Society
- Mike Trepanier, Northwest Invasive Plant Council
- Rena Vandenbos, Selkirk College
- Jennifer Vogel, Central Kootenay Invasive Plant Committee
- Will Warnock, Canadian Columbia River Inter-Tribal Fisheries Commission
- Kate Wilson, Alberta Environment & Sustainable Resource Development

Advisors included James Littley (Okanagan Water Board), Val Miller (MFLNRO), Krista Watts (Columbia Power Corporation) and Tom Woolf (Idaho Department of Agriculture). Khaylish Fraser and Chris Harkness (CKISS) conducted background research. Tim Hicks (CBT), Crystal Klym (formerly CKIPC), and Jennifer Vogel (CKISS) provided project support and direction. Kathleen McGuiness (Touchstone GIS Services) prepared the maps.

# APPENDIX B: LIST OF ACRONYMS

AIS	Aquatic Invasive Species
CCRIFC	Canadian Columbia River Inter-Tribal Fisheries Commission
CDD	Clean, Drain, Dry
CKISS	Central Kootenay Invasive Species Society
СРС	Columbia Power Corporation
CSISS	Columbia Shuswap Invasive Species Society
EDRR	Early Detection, Rapid Response
EKISC	East Kootenay Invasive Species Council
FWCP	Fish and Wildlife Compensation Program – Columbia Basin
IAPP	Invasive Alien Plant Program application (Provincial government database for invasive plants)
IASP	Invasive Alien Species Program application (IAPP being developed to incorporate invasive species)
ISCBC	Invasive Species Council of BC
KNC	Ktunaxa Nation Council
MFLNRO	BC Ministry of Forests, Lands and Natural Resource Operations
MOE	BC Ministry of Environment
ΜΟΤΙ	BC Ministry of Transportation and Infrastructure
NWIPC	Northwest Invasive Plant Council
PDO	Pend D'Oreille (River)
RAPP	Report All Poachers and Polluters (provincial government phone line)
ZQM	Zebra and quagga (dreissenid) mussels

# APPENDIX C: COMPLETED ACTIVITIES

Goal	Date Completed	Comments
Goal 1: Coordination and Collaboration		
Form a basin-wide AIS Working Group (that includes a representative from each regional invasive plant committee) to oversee implementation of this Program	April 2016	
Designate an AIS Basin-wide Lead Coordinator for the Columbia Basin AIS Program	May 2015	Khaylish Fraser is CB AIS Program Coordinator
Identify an AIS Coordinator for each regional invasive species organization (in addition to the AIS Lead Coordinator) to maintain communication for on-the-ground coordination of efforts	2015	
Develop and maintain a list of all local organizations involved in AIS including their roles and responsibilities, their activities, and waterbodies in which they are active	May 2015	
Revisit this AIS Program Framework annually to check-in with previous year's activities and adapt and modify this document as required	April 2016	CBAIS Steering Committee met on 5 April 2016 to review and update Framework
Develop and maintain a list of priority species with their associated known locations and pathways of introduction	May 2015	
Monitor success of AIS Program and associated activities through an annual review of committee and partner achievements	April 2016	CBAIS Steering Committee met on 5 April 2016 to discuss committee and partner activities and achievements
Develop and utilize a method of evaluating the outreach program by creating a baseline survey to measure change in knowledge and/or behaviour	June 2015	
Goal 2: Education and Outreach		
Identify and maintain a list of all relevant audiences to target for presentations, brochures, posters	May 2015	
Develop a handout of boat and car wash stations available that do not drain into natural water bodies and advertise these to boaters	August 2015	

### APPENDIX D: AQUATIC AND RIPARIAN SPECIES REGULATED IN BC.

Invasive Species	Weed Control Act	Community Charters Act Spheres of Concurrent Jurisdiction	Forest and Range Practices Act, Invasive Plants Reg.	Weed Control Act (Controlled Alien Species Reg.)
Yellow flag iris	$\checkmark$	$\checkmark$	$\checkmark$	
Purple Loosestrife	$\checkmark$	$\checkmark$		
Himalayan Balsam		$\checkmark$		
Invasive knotweeds	$\checkmark$	$\checkmark$		
Flowering rush	$\checkmark$	✓		
Eurasian water-milfoil		$\checkmark$		
Common reed		$\checkmark$		
Curly pondweed		$\checkmark$		
Reed canary grass		$\checkmark$		
Hydrilla		✓		
Bullfrog		$\checkmark$		
Zebra mussels				✓
Quagga mussels				✓

For a full list of Controlled Alien Species, see <u>http://www.env.gov.bc.ca/fw/wildlifeactreview/cas/</u>.

### APPENDIX E: DRAFT RANKING MATRIX FOR MONITORING PRIORITY OF WATER BODIES.

This ranking tool is designed to help prioritize monitoring, outreach and boat wash sites by indicating waterbodies with the highest priority for AIS Introduction and the greatest potential impacts. The ranking tool was adapted from one in Idaho<sup>15</sup>. This version is in draft form until several regions have applied and adapted the tool. A document on "*How to use the AIS Ranking Tool*" has also been developed.

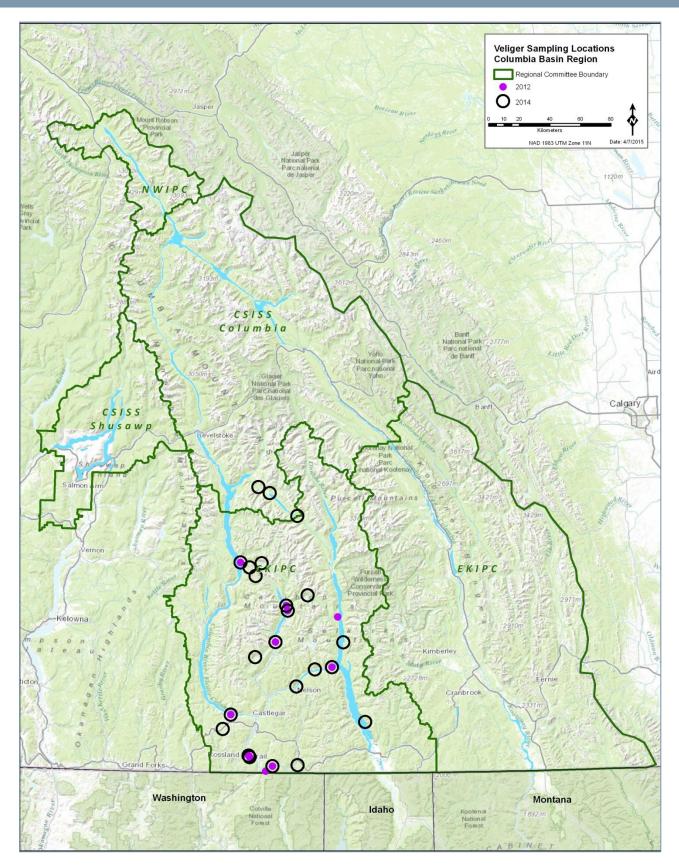
Factor	Ranking	Comments
Probability of AIS Introduction	(Use)	•
# Boat Launches into	• 1 ramp = 1 points	This is a proxy for the amount of boat traffic into this waterbody.
waterbody	• 2-3 ramps = 3 points	
	• 4-5 ramps = 4 points	
	<ul> <li>More than 5 ramps = 7 points</li> </ul>	
Moorage	If a waterbody has a boat moorage facility, the	This information was used to factor in long term boater usage
	waterbody is given 4 points.	(vs. "day tripper" use). Long-term usage is seen as higher risk for
		inoculation of a waterbody.
Water-based events e.g.	Waterbodies that have at least one event per	This data was factored into use due to the large number of out-
fishing/ wakeboard/ kayak	year are given 3 points.	of-province boats that compete in these events.
festivals and tournaments		
Ease of Access	By paved road (5 points)	More tourism and boat traffic with easier access, therefore
	By gravel road (3 points)	more likelihood of AIS introduction
	By foot (1 point)	
Proximity to source	Upstream source of AIS (of category being	Waterbodies that already have an upstream AIS population
population	monitored) (6 points)	would be more likely to have natural introduction
Severity of Consequence of Al	S Establishment and Spread	
Endangered/Threatened	If a waterbody has endangered species, it is	The presence of these species is a proxy for ecological impacts of
Species	given 6 points,	invasion. Use Ecosystem Explorer for amphibians and fish
	if a waterbody has threatened species, it is	species.
	given 3 points.	
# Hydro-electric facilities and	A point is given for each water intake present	The number of these facilities is a proxy for the economic
water intakes	in the waterbody; large dams and	impacts of invasion.
	hydroelectric facilities receive 5 points	
Recreation	Points for # recreation icons in the Backroads	The number of these icons is a proxy for the recreational
	Mapbook (1=1; 2 to 4=2; 5+=3)	impacts of AIS on this waterbody
		Include the following icons: Anchorage; Boat launch; Beach;
		Campsites; Canoe access; Diving; Fishing; Paddling; Picnic site;
		Portage; Resort; Wildlife viewing; Windsurfing; Float Plane
Size of waterbody (as	< 2 km = 1 point	This is a proxy for the difficulty of control. Small discrete lakes
measured at longest/widest	2 to 4 km = 2 points	may have more control options than larger or connected
point)	Greater than 4 km = 3 points	waterbodies. Note backroad mapbook is 1 cm = 2 km

<sup>&</sup>lt;sup>15</sup> <u>http://www.aquatics.org/musselreport.pdf</u>

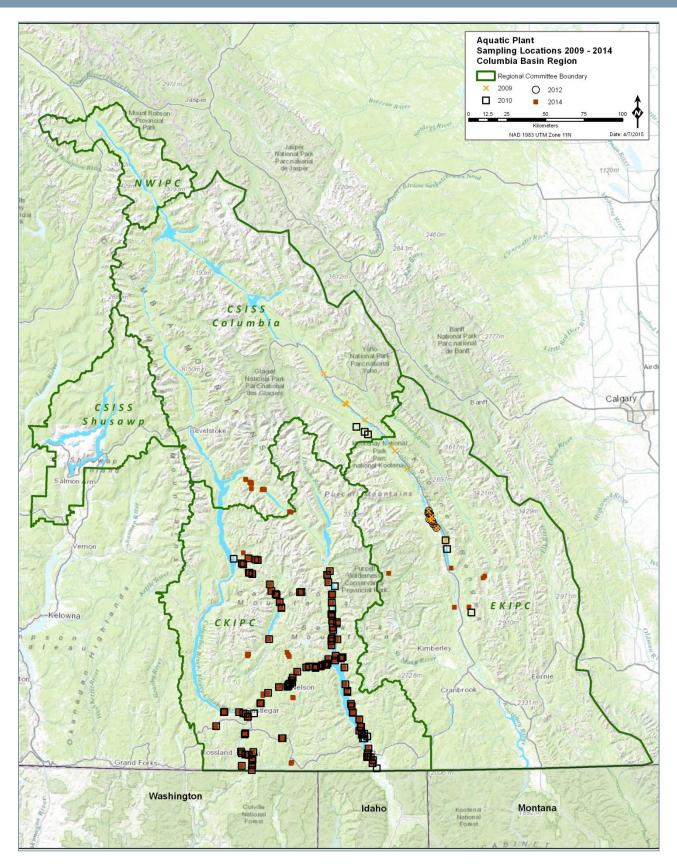
#### **RANKING DESCRIPTION**

Critical	Greater than 20 points	"Critical" waterbodies are either highly susceptible to invasion and/or have significant threatened and endangered species concerns. In a "Critical" waterbody, it is considered essential that robust monitoring continue.
High Priority	10-19 Points	"High Priority" waterbodies are considered susceptible to invasion and/or have significant consequences.
Medium Priority	1-10 points	"Medium Priority" waterbodies have limited access/ low use and/or less significant impacts. These waterbodies are the lowest priority for monitoring

## APPENDIX F: MAP OF VELIGER MONITORING SITES (2012-14)



### APPENDIX G: MAP OF AQUATIC PLANT SAMPLING SITES (2010-14)



## APPENDIX H: AIS LOCATIONS

Maps on following pages

